Society for American Archaeology

A Crisis of Identity: Late Classic Competition and Interaction on the Southeast Maya Periphery Author(s): Edward Schortman and Seiichi Nakamura Source: Latin American Antiquity, Vol. 2, No. 4 (Dec., 1991), pp. 311-336 Published by: Society for American Archaeology Stable URL: <u>http://www.jstor.org/stable/971781</u> Accessed: 28/10/2013 12:40

Your use of the JSTOR archive indicates your acceptance of the Terms & Conditions of Use, available at http://www.jstor.org/page/info/about/policies/terms.jsp

JSTOR is a not-for-profit service that helps scholars, researchers, and students discover, use, and build upon a wide range of content in a trusted digital archive. We use information technology and tools to increase productivity and facilitate new forms of scholarship. For more information about JSTOR, please contact support@jstor.org.



Society for American Archaeology is collaborating with JSTOR to digitize, preserve and extend access to Latin American Antiquity.

http://www.jstor.org

A CRISIS OF IDENTITY: LATE CLASSIC COMPETITION AND INTERACTION ON THE SOUTHEAST MAYA PERIPHERY

Edward Schortman and Seiichi Nakamura

Archaeologists frequently assume that when cultures interact with each other the most complex partner dominates the transactions. We propose that this is a misleadingly simple view of a complex process. A framework for modeling intersocietal interaction and understanding its sociopolitical consequences is outlined here. This theoretical structure calls attention to who is actually involved in the interaction process, how these transactions are carried out, and what the goals of the contact partners are. The complex material patterns from two neighboring areas of Late Classic (A.D. 600–950) southeast Mesoamerica are then examined using the proposed model to see what insights into ancient interaction processes it can provide.

Los arqueólogos frecuentemente asumen que las culturas son entidades homogéneas que interactúan mutuamente, y cuando esto sucede, la parte más compleja domina. En este trabajo se propone que éste es un punto de vista erróneo y demasiado simplista, ya que el proceso es complejo. Las interacciones entre sociedades se lleva a cabo no por culturas, sino por facciones dentro de las sociedades en cuestión. Estas facciones interactúan bajo la perspectiva de la identidad social, en tanto que categoría aceptada por todas las partes. El marco de referencia del modelo de interacción de sociedades y de sus consecuencias sociopolíticas está diseñado utilizando este concepto. Esta estructura teórica pone énfasis sobre el agente involucrado en el proceso de interacción, en la forma en que estas relaciones se llevan a cabo y en las metas que tienen las partes en contacto.

Én dos regiones adyacentes del sureste de Mesoamérica (el valle del Bajo Motagua, Guatemala, y la región de La Entrada, Honduras) durante el Clásico Tardío (600–900 D.C.), se observaron tres patrones complejos con base en datos arqueológicos. Estos son: el patrón de las tierras bajas mayas, el patrón del Bajo Motagua y el patrón de transformación cultural intermedia. En este artículo, se examinan estos tres patrones utilizando el modelo propuesto para ver qué perspectivas emergen respecto del proceso de interacción en la antigüedad. En consecuencia, se propone una hipótesis que considera que la formación de estos tres patrones de interacción entre las élites se origina por competencia sobre recursos y por el deseo de las élites de facilitar, controlar y monopolizar los flujos interregionales. Asimismo, en el transfondo de la formación de estos ambientes se supone que se encuentra el conflicto entre Copán y Quiriguá, durante el siglo VIII.

This article addresses general questions of interregional interaction within the context of a specific portion of the southeast Maya periphery (eastern Guatemala, western Honduras, and El Salvador). The areas under scrutiny are the lower Motagua Valley, northeastern Guatemala, and the neighboring La Venta and Florida valleys (together comprising the La Entrada region), northwestern Honduras (Figure 1). Traditionally, southeast Maya periphery research has been phrased in terms of contrasts and contact between two monolithic cultural entities, the Lowland Maya, represented at the sites of Quiriguá and Copán, and non-Maya. Research has focused on the former with the non-Maya portions of the southeast receiving systematic attention only over the past 25 years. This disparity follows from the often implicit assumption that non-Maya polities were relatively simple, passive recipients of Lowland Maya innovations (cf. Beaudry 1987; Earnest and Demarest 1987; Schortman and Urban 1986). We have also tended to ignore the behavioral implications of the attribution "Lowland Maya." Those of us working in the southeast have been guilty, therefore, of two common archaeological shortcomings: (1) thinking of cultures (Maya and non-Maya in this case) as homogenous entities that act and interact as though alive (e.g., see papers in Hodder [1978]); and (2)

Latin American Antiquity, 2(4), 1991, pp. 331–336. Copyright © 1991 by the Society for American Archaeology

Edward Schortman, Department of Anthropology and Sociology, Kenyon College, Gambier, OH 43022 Seiichi Nakamura, La Entrada Archaeological Project, Colonia Vanessa, La Entrada, Copán, Honduras, Central America

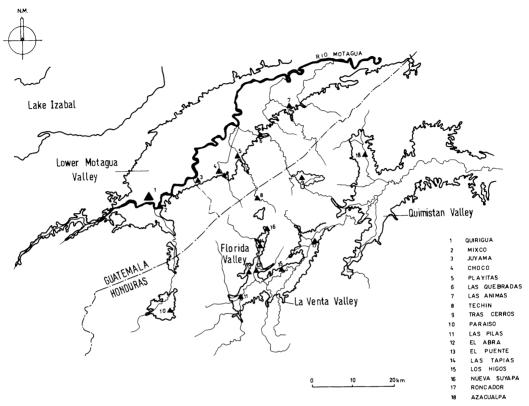


Figure 1. The Lower Motagua and La Venta Regions, illustrating the location of major sites mentioned in the text.

assuming that intersocietal transactions are always dominated by the most complexly organized interaction partner.

We will attempt to undermine both premises. In doing so two related queries will be addressed with broad implications for the study of prehistoric interaction processes: (1) What social entities actually take part in intersocietal contacts?, and (2) How do these transactions overcome obstacles of language and mistrust that frequently separate societies? One of us has discussed these points in some detail elsewhere (Schortman 1989; Schortman and Urban 1987). In essence, we argue that intersocietal interaction is carried out not by cultures but by factions within them. These factions deal with each other in terms of *social identities*, mutually agreed upon, self-ascribed cultural categories to which are attached specific behavioral expectations (Rapoport 1982:170, 183, 191). In order for this classification scheme to be useful affiliations must be expressed by easily visible, prominent cues such as elements of dress, physique, and ornamentation (Deagan 1983; Wobst 1977). These cues are cultural-orientation devices that clarify to the participants what categories of people are present and, hence, what behaviors to expect (Rapoport 1982:181–183; Wiessner 1983:257). People have a number of different social identities that they can actualize, though limits to the available set may be imposed by factors over which individuals have no control (Lyman and Douglass 1973; O'Brien 1986:899; Shennan 1989:28; Worsley 1984:246).

This consideration takes us from an appreciation of identities as static features of the social landscape to the dynamics of their manipulation. Interpersonal interactions, in this view, are seen as competitions over resources. In order to succeed in these struggles individuals choose from among their available affiliations the ones that will give them the greatest advantages vis à vis other social actors who, themselves, are displaying particular identities (Cohen 1978:388; Handelman 1977: 187–189, 193–194; Royce 1982:24, 26; Vincent 1974:376). Social affiliations, therefore, form around encounters focused on specific resources, the importance of which regularly brings people together and requires predictable interaction conducted in terms of agreed upon conceptual categories proclaimed by generally understood symbols (Barth 1969:15–18; Cohen 1978:388; Shibutani and Kwan 1965:38–39, 67–68). *Salient social identities* coalesce around a particularly important resource set (Basham 1976:8; Blu 1980:33; Cohen 1978:396). These are the most commonly used affiliations within an individual's repertoire. They develop where people holding the same identity consistently unite in opposition to individuals proclaiming other social identities at the same level of generalization (Handelman 1977:196–197; Shibutani and Kwan 1965:208–210; Worsley 1984:247). Salient affiliations serve as the basis for group action to secure and/or maintain control over an important resource(s) (Rapoport 1982:191–192; Worsley 1984:249). This feeling of solidarity is ultimately founded on shared patterns of behavior motivated by similar assumptions, values, and standards of evaluation (Barth 1969:10, 13; Cohen 1978:383, 386–387; Royce 1982:18, 25; Shibutani and Kwan 1965:40–41, 43–44; Vincent 1974:376).

The relation between salient identities and competition over important resources is amply attested in the ethnographic and ethnohistoric literature. The Hausa trading network in contemporary Nigeria is a web of spatially dispersed enclaves the members of which share a salient Hausa identity formed and maintained around their monopoly over long-distance trade in certain items (Cohen 1969). Participation in this commerce is limited to those expressing the Hausa affiliation symbolized by the public manipulation of recognized diacritics including elements of language and religion (Cohen 1969). The Hausa are merely the most recent example of a whole series of earlier identity networks in west (e.g., Curtin 1975) and east Africa (e.g., Donley 1982) the roots of which extend back into the precolonial era (see also Curtin 1984). In all of these cases interregional trade was carried out among and monopolized by holders of the same salient affiliation residing at crucial points within exchange networks. Numerous salient affiliations also arose in colonial Africa and South America based on competition over a variety of resources, including government jobs (e.g., Despres 1975; O'Brien 1986; Skinner 1975). In each of the above cases salient identities, symbolized by a wide range of easily visible, generally recognized symbols, were strategically used to obtain and control a desired resource. Subsequent interaction was conducted, despite competition, across identity boundaries, guided by the behavioral expectations associated with these affiliations.

Salient identities develop, therefore, as means to an end and may exist on a local or interregional scale depending on the nature and distribution of the resources under contention (Kamp and Yoffee 1981:89; McGuire 1982:160–161). These categories are not immutable; rather their importance varies in accordance with their changing relation to resources (Lyman and Douglass 1973; O'Brien 1986:898–902; Worsley 1984:251). Colonial administrations in East Africa favored groups under their control with "tribal" identities, while the nationalist leaders who followed them did not. Tribal loyalties conflicted with allegiance to newly independent states. Since government favor could determine success in obtaining employment in the bureaucracy, there was a marked decrease in the number of people proclaiming tribal affiliations after independence in East Africa (Arens 1978).

The advantage of the social-identity concept is that it shifts attention from spatially distinct cultures to interaction networks maintained by social categories. It also forces us to try and answer such basic questions as, "Who is actually involved in intersocietal transactions and what are their goals?" The recognition of salient identities in the archaeological record is certainly not easy. Attention must focus on patterned associations of stylistic choices that reflect the shared assumptions, values, and standards of identity holders. Style is stressed because the configurations must result from choices made among a number of options. Patterns whose form and distribution are narrowly determined by environmental or physical constraints reveal very little about the presence and distribution of salient affiliations. A particularly effective adaptive strategy, for example, may spread among people who have little else in common (Barth 1969:11–13; Kamp and Yoffee 1981:95). All archaeologically recovered materials, therefore, do not have equal potentials for symbolizing or reflecting social-identity membership. In this article we focus on aspects of site planning, the nature and distribution of monuments, structure form and decoration, and artifact styles in reconstructing

identity patterns in the areas under study. As argued elsewhere (Schortman 1984, 1989, 1993), each of these variables involves some element of choice. They also relate to proxemic, ideological, and social assumptions, standards, and values that are at the core of a people's perception of themselves and their place in the world.

The present essay focuses on interactions among elites. This privileged group usually has the greatest freedom of any social faction to initiate and sustain contacts beyond their immediate social boundaries. They also have the power to precipitate wide-ranging changes within the polities they rule as a result of these contacts. Concentration on the relations among paramounts, therefore, offers the greatest opportunity to reconstruct processes of interregional interaction and understand their sociopolitical effects (Barnes 1986; Renfrew 1986; Schortman and Urban 1987). On a practical level, we also know a great deal more about elite-related material patterns than those pertaining to commoners. As noted below, this is especially the case in the lower Motagua Valley. We will, therefore, operate on the assumption that elite interactions are those with the greatest sociopolitical significance, at least in prehistory. This assumption, in turn, is no more than a hypothesis demanding evaluation against a much broader data base.

THE REGIONS

Prehistoric human occupation within the southeast Maya periphery extends from at least the Early Preclassic (1200-800 B.C.) through to the Spanish Conquest in the sixteenth century A.D. (see papers in Boone and Willey [1988] for a recent review). Sociopolitical complexity within the area seems to have peaked during the Late Classic period (A.D. 600-950) when centers containing monumental architecture (platforms 1.5 m or higher) are found in all investigated regions. The Quiriguá and Copán polities, whose ruling dynasties were probably incorporated within a Lowland Maya identity network during the preceding Early Classic interval (A.D. 200-600), both achieved their maximum areal extents and greatest degrees of political centralization during the Late Classic (e.g., Fash 1988; Sharer 1990). Extant hieroglyphic texts from both centers provide some insights into their complex interrelations. Subordinate to Copán in the seventh century, Quiriguá obtained its independence in A.D. 737 when its ruler Cauac Sky defeated and captured the Copán paramount, 18 Rabbit (Riese 1988; Sharer 1990). The Copán polity, despite a brief renaissance under the leadership of Yax Pac, soon suffered a decline culminating in the abandonment of the site core in the early ninth century (e.g., Fash 1983, 1988; Webster 1988; Webster and Gonlin 1988). Quiriguá's rulers survived somewhat longer, but the center had lost its political significance by the end of the same century (Sharer 1990). It is often assumed, as noted above, that these polities dominated the contemporary southeast throughout the Classic period. Two of the zones that supposedly fell within their sway were the lower Motagua Valley northeast of Quiriguá and the La Entrada region east of Copán.

The lower Motagua Valley is a massive, southwest-northeast-trending physiographic zone, roughly 100 m asl, covering ca. 2,000 km² of broad, flat, agriculturally productive flood plain of the Río Motagua (Figure 1). Bounded on the northwest and southeast by the steep escarpments of the Sierra de las Minas and Espíritu Santo ranges respectively, the valley begins 7 km southwest of Quiriguá, where the Motagua issues from its narrowly defined course through the hills, and runs to the Caribbean coast. Ten major tributaries feed the lower reaches of the Motagua providing both water and, on the southeast in particular, passes over the high mountains to adjoining regions. Much of this moist, tropical-lowland environment is now devoted to cattle pasture and commercial banana cultivation.

The La Entrada region lies ca. 22.5 km to the southeast across the Sierra de Espíritu Santo (Figure 1). This zone contains the adjoining La Venta (on the east) and Florida (on the west) valleys along with natural corridors leading to neighboring areas. Watered by the Río Chamelecón and three of its principal tributaries, the La Venta Valley covers 65 km² of flat-to-rolling bottomland 400–500 m asl. Relatively large expanses of arable land are found here. The Florida Valley, in turn, is drained by the Río Chamelecón and two of its principal tributaries, which have their headwaters near the Guatemalan border. This zone covers 75 km² of flat-to-undulating terrain 450–550 m asl. Large expanses of arable land are located only over its central and southern extent. Rainfall levels are

relatively high in both valleys, 1,200–2,000 mm per year (AID Resources Inventory Center 1966: L7-B; SECOPT 1986:74–75), roughly equivalent to the annual average precipitation in the lower Motagua Valley (Vivo Escoto 1964:213; West and Augelli 1976:45; Whetten 1974:Table 1). The higher elevation of the La Entrada region places it in the Tropical Dryforest and Subtropical Rainforest zones (SECOPT 1986:82–83) as opposed to the Tropical Rainforest Zone in which the lower Motagua Valley falls (Wagner 1964:Figure 1). The fertile bottomlands of the La Entrada region are primarily devoted to cattle pasture and maize cultivation. Passes exiting the region follow the Chamelecón and its tributaries, including three that breach the Sierra de Espíritu Santo heading toward the lower Motagua Valley (Nakamura 1987a, 1988; Nakamura et al. 1991).

The La Entrada and lower Motagua zones have been overshadowed by their better-known Lowland Maya neighbors. Earlier, superficial surveys in both areas (e.g., Berlin [1952]; Sapper [1895, 1897]; Stromsvik [1936] in the lower Motagua Valley; Lothrop [1921]; Morley [1920:384-386]; Pahl [1977]; Richardson [1940]; Sapper [1898]; Squier [1883:468-480]; Yde [1938:48-57] for La Entrada) have been succeeded by systematic investigations only in recent years (Nakamura et al. 1991; Nowak 1973a, 1973b, 1975; Schortman 1984, 1986). The data bases resulting from the latter work are very different. This is due to both the varied goals of the lower Motagua and La Entrada projects and the logistical problems they faced. Within the lower Motagua Valley our focus was on the nature of Late Classic Lowland Maya/non-Maya contacts and their effects on the interaction partners. "Lowland Maya culture" is traditionally defined by elite material patterns. Consequently, the lower Motagua Valley Project concentrated on the location and study of only the largest wider-valley sites. the presumed capitals of local polities and centers of elite activity. The sheer size of the valley as well as the deep burial of small sites and pre-Late Classic loci by river-deposited alluvium (Ashmore 1981) also encouraged a narrow research focus on physically salient, Late Classic centers (Schortman 1984, 1993). Specifically, investigation concentrated on 180 km² in the southeast portion of the region where earlier work had identified a dense aggregation of sizable settlements (Nowak 1973b). Within this valley segment 13 sites were recorded, 9 of which contained monumental architecture (Table 1). In addition to mapping these loci, 23 structures and 4 monument settings were excavated at Choco, Playitas, and Las Quebradas, 3 of the largest centers. This work, plus the analysis of the 12,095 ceramics and 2,474 other artifacts recovered, forms the basis for reconstructing local chronology, material patterns, and the direction and intensity of intersocietal ties. Nakamura continued the survey in 1987. He and his colleagues examined previously uninvestigated areas along potential communication routes leading into the lower Motagua from La Entrada (Nakamura 1988). Three monumental sites incorporated in this discussion were located and at least partially mapped during the reconnaissance.

The La Entrada Project was motivated by a desire to fill the data vacuum between Copán and more remote areas such as the Sula Plain, Naco Valley, and the middle Ulua region. Work in this strategically situated zone was, therefore, designed to accumulate basic archaeological data on the full range of ancient settlements and occupation sequences. These data form the basis for a second phase of more intensive studies. As a result, 150 km² comprising the La Venta and Florida valleys along with natural corridors exiting the area were thoroughly examined. Subsequently the survey was extended toward the Quimistan Valley and the Tras Cerros pocket. The latter is a 15 km² valley situated 620–660 m asl within the Sierra de Espíritu Santo range (Figure 1). A total of 688 sites representing various levels of complexity has been located, and nearly all of those containing structures (344 sites) have been mapped. Test pitting, geared to collecting chronological information, was pursued at 37 sites (Nakamura et al. 1991). A total of 8,960 ceramic rim sherds has been analyzed (Sato 1991) along with 12,126 lithic items (Aoyama 1991).

Sites were defined differently on the two projects. Whereas Schortman tended to group closely spaced monumental loci into single "site zones," Nakamura (1987a:132) distinguished individual sites if they were separated by 100 m or more of apparently open space. Consequently, loci within the lower Motagua Valley that would be defined as separate sites by Nakamura are often grouped into single large entities by Schortman and vice versa in La Entrada. This discrepancy is accounted for in our comparisons.

Our respective data bases are, therefore, not strictly comparable. Both projects have, however,

Site Name	Number of Court Group	Number of Structures
Lower Motagua network		
Playitas	4 ª	253
Las Quebradas	3	295
Quebrada Grande	4	49
Choco	1	84
Comanche Farm	1	23
Juyama	2	109
Bobos	1	34
Mojanales	1	7
Arapahoe Viejo	1	23
Tepemechin	1	43
Las Animas	1	I.I.
Río Negro	1	I.I.
Techin	1	66
Tras Cerros	5	62
Intermediate acculturation		
Nueva Suyapa	1	16
Roncador	N.A.	208
Lowland Maya network		
Los Higos	N.A.	27
El Abra	3	193
Las Pilas	3	197
El Puente	N.A.	200
Las Tapias	N.A.	34

 Table 1. Principal Monumental Centers in the lower Motagua and La Entrada Regions.

Note: The numbers of structures given for each site include both disturbed and undisturbed constructions and are conservative. Playitas, Las Quebradas, and the nine sites studied by the La Entrada Project (Techin to Las Tapias in the list) were the most thoroughly surveyed loci, the others were more cursorily investigated. Additional work would almost surely reveal more constructions at each site. Only Category 5 sites from the La Entrada region are included here. "I.I." indicates that insufficient information is available even to estimate the number of structures at these sites. "N.A." indicates that these sites do not possess court groups but are dominated by a single large plaza complex.

^a One of the Playitas quadrangles seems to predate the other three, falling within the period A.D. 700-750, while the remainder date to the century or so following A.D. 750.

generated considerable information on Late Classic major centers, dominated by monumental patio groups, the presumed capitals of ancient political units (these include La Entrada sites in Category 5 of the regional site hierarchy, listed in Table 1 [Nakamura 1987a:133; Nakamura et al. 1991]). A comparison of the material patterns related to these sites should shed some light on elite organization, interregional contacts, and the extent to which these variables were influenced by dealings with Lowland Maya rulers.

MATERIAL AND SOCIOCULTURAL PATTERNS

The two areas under study contained at least three Late Classic elite networks defined by the distribution of material forms: Lowland Maya, lower Motagua, and intermediate acculturation.

The Lowland Maya

The material patterns characteristic of Quiriguá, Copán, and their immediate hinterlands are well known and have been described in detail elsewhere (e.g., Ashmore 1981, 1984, 1991; Baudez 1983;

Fash 1983, 1988; Jones and Sharer 1986; Jones et al. 1983; Sanders 1986; Sharer 1978, 1988, 1990; Webster 1988). Suffice it to say that Quiriguá, Copán, and the large sites in their immediate hinterlands generally share elements of Lowland Maya elite material culture: elaborately carved monuments with hieroglyphic inscriptions; massive substructure platforms faced with cut stone and surmounted by masonry superstructures in a variety of temple, shrine, and palace forms, often roofed using the corbel vault; ball courts and other distinctive structure groupings including an acropolis and quadrangle forms (Schortman 1986:116–117). These material patterns reflect the existence of centralized sociopolitical systems the leaders of which maintained extensive and close ties with similarly constituted elite throughout the Maya Lowlands (Ashmore 1981; Freidel 1979, 1981; Sabloff 1986; Schortman 1986; Sharer 1990).

Five La Entrada regional centers (Las Pilas, El Abra, El Puente, Los Higos, and Las Tapias), also fall within this interaction system, possessing material and sociopolitical patterns similar to those attested at Copán and Quiriguá. These massive loci are each dominated by one or more rectilinear plaza groups defined by 4–20 monumental structures, the largest of which stand 12 m high. The sizes of these plaza units point to the presence of powerful elite residents within them. Site-core organization, however, varies among loci. In some cases the site core is a quadrangle (e.g., Las Pilas, El Abra; Figures 2 and 3) with 2–3 corners closed by construction. These are not precisely comparable to lower Motagua forms as La Entrada examples lack the complex arrangement of adjoining courts. El Abra (Figure 3), Los Higos (Figure 4), and Las Tapias (Figure 5) reflect the diversity of monumental structure groups. Distinctive Maya structure types such as temples, identified by their pyramidal substructures, have been noted at Los Higos (Str. 1), El Puente (Str. 1), El Abra (Str. 1) and Las Tapias (Str. 14). Monumental substructures at these centers are faced with cut-stone blocks, most fashioned from locally available tuff, thereby conforming to Lowland Maya canons of construction (Las Tapias is an exception in that tuff masonry is only found on Str. 14).

Monumental substructure facings are liberally covered with plaster in the five La Entrada cases. Summits of large platforms probably supported at least partial masonry constructions as indicated by the numerous fragments of stone sculpture found at all but one center. Vault stones have been recovered from Los Higos and El Puente implying the Lowland Maya practice of corbel vaulting.

The arrangement of humbler, nonmonumental platforms attests to considerable diversity in intrasite planning. At El Abra low platforms are generally nucleated around monumental cores. Nonmonumental patio groups are situated at some remove from the El Puente and Las Pilas site centers. Humble platforms are almost entirely lacking at Los Higos and Las Tapias. Information on nonmonumental platform construction from La Entrada remains sparse. At centers near tuff quarries, such as El Puente and El Abra, at least some humble structures were faced with cut blocks of this material. Platform summits probably supported perishable constructions, little evidence of standing masonry having been recovered.

The ceramics of these centers show their greatest similarities with both utilitarian and "fine" vessels from Copán. Of 21 Late Classic ceramic groups preliminarily defined for the La Entrada region, nine have close analogs at Copán (Sato 1991). These taxa include large, unslipped jars with light coffee-brown paste (Tangos Group in La Entrada, Zico Group in Copán), a wide range of redpainted and/or incised utilitarian jars and bowls of apparent local manufacture (Masica Incised Group in La Entrada, Reina, and Cruz Incised types in Copán; Nicolás Group in La Entrada, Lorenzo Group in Copán). Elaborately decorated polychromes are very common in Late Classic excavated and surface collections with the possible exception of Los Higos.

Sculpture fragments and hieroglyphic inscriptions are found at these centers as well as at some smaller La Entrada monumental sites. Many pieces of La Entrada sculpture are stylistically similar to Copán examples. Glyphic texts were found on Stela 1 from Los Higos (Morley 1920:384–386, Figure 62; Pahl 1977; Schele 1991) and on an alabaster bowl reportedly from El Abra (Nakamura et al. 1991; Riese 1984, 1988:88; Schele 1991). Fragmentary inscriptions have been recovered from Las Pilas (Nakamura et al. 1991; Schele 1991), Los Higos (Nakamura et al. 1991; Schele 1991), El Puente (Yde 1938), and on a Surlo vessel presumably from El Abra. Emblem glyphs have been at least tentatively identified for Las Pilas and Los Higos (Pahl 1977:139; Schele 1991). The El Abra vase inscription mentions the sixteenth Copán ruler, Yax-Pac (Schele 1991). The Los Higos Stela

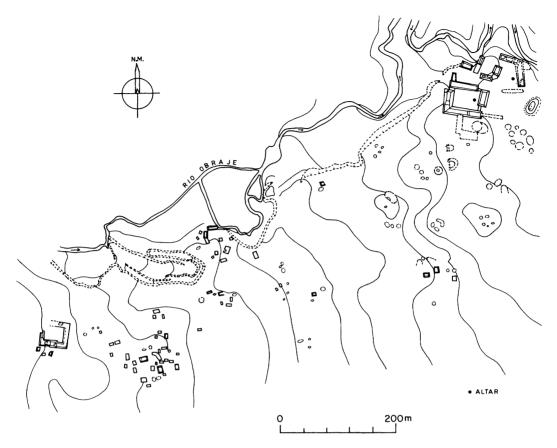


Figure 2. Site of La Pilas.

1 text refers to the individual depicted on the monument as an *ahau*, a term reserved for Maya nobles of the highest rank (Schele 1991). This person wears distinctive Copanec symbols of power, including the turban headdress and pectoral, and is engaged in such Lowland Maya elite practices as bloodletting and structure dedication (Pahl 1977:136; Schele 1991). These data confirm the existence of close ties between Late Classic Los Higos and Copán, possibly cemented by intermarriage among the elite houses (Pahl 1977:141–142; Schele 1991).

Each La Entrada center is the capital of an autonomous polity. Their independence is inferred from the equivalent sizes of the centers in question, the considerable amounts of labor invested in their monumental constructions, and their fairly regular spacing. Smaller subsidiary administrative loci (Category 3-4) as well as the humbler residences of the nonelite population are distributed around the capitals. The development of these polities is most likely contemporary with Copán's growth and expansion during the Middle Classic (Nakamura et al. 1991).

The Lower Motagua

Beginning 12 km northeast of Quiriguá are 12 large centers whose residents did not participate in the Lowland Maya pattern. The contemporaneity of these loci and Quiriguá is indicated by their sharing a large number of ceramic taxa, which also points to close communication on some level. The large size of many Late Classic lower Motagua centers suggests that their lack of Lowland Maya material patterns is not due to the absence of powerful elites outside Quiriguá. The sites incorporated within this network are found both within the lower Motagua Valley and outside it: Techin in the

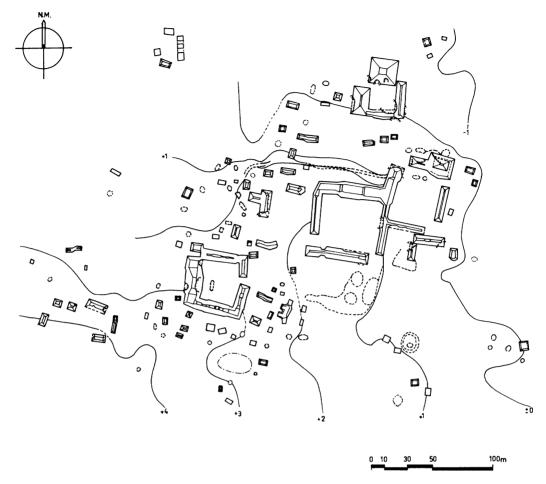


Figure 3. Site of El Abra.

natural corridor linking the lower Motagua and Florida valleys, and the monumental sites of Tras Cerros and Piladeros in the intermontane pocket between the lower Motagua and Quimistan valleys (Figure 1). All are large centers dominated by sizable monumental courts, which alone suggest the presence of powerful, resident scions. The visible constructions at these centers were apparently built, used, and abandoned over a limited portion of the Late Classic, roughly A.D. 700–850 (Schortman 1984, 1993). This estimate is based on comparison of excavated and surface-collected ceramics with the Quiriguá sequence (no material suitable for radiocarbon assays has been recovered). The short duration of occupation is also supported by the paucity of artifacts recovered from construction fill and the shallowness of recovered middens (Schortman 1993). Excavations undertaken at Choco, Playitas, and Las Quebradas serve as the basis for interpreting patterns seen at unexcavated sites.

Lower Motagua monumental foci consist of at least one quadrangle composed of four long, massive platforms 2–8 m high arranged at right angles around a court. At least two corners providing access to the court were closed by construction linking adjoining platforms; commonly all four corners were sealed. The courts thus enclosed ranged from 920 to 5,330 m² and were variably surfaced, with pebbles or stone slabs in some cases, and elsewhere left as exposed earth. The quadrangle was the basic module from which monumental courts were constructed; elaborate versions consisted of two to four adjoining court complexes sharing a structure(s) between them (Figures 6–8). The largest

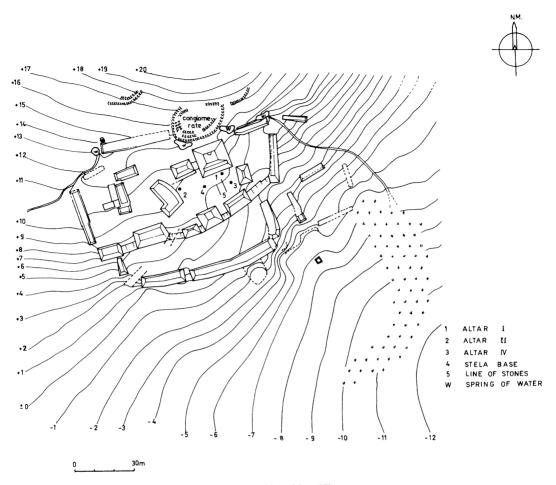


Figure 4. Site of Los Higos.

centers, Playitas, Las Quebradas, Quebrada Grande, Las Animas, and Tras Cerros, have several contemporary quadrangles ranked in terms of their overall sizes and complexity (Figure 7). The smaller sites in the sample are generally dominated by one or, at most, two relatively simple quadrangles. Techin and Choco are exceptions, their large (13,350 m² and 15,675 m² respectively) and complex court units are not accompanied by a graded series of simpler quadrangles (Figures 6 and 8). Excavations conducted within the court complexes yielded quantities of utilitarian ceramics along with chipped- and ground-stone tools. This evidence suggests that the quadrangles functioned, in part, as elite residences.

Smaller structures surround these architectural foci. They appear either singly or, more commonly, in groups of three to six around a common patio. Excavation of six humble platforms recovered domestic ceramic and lithic debris. Most likely these patio groups are the physical remains of nonelite households. Lower structures tend to concentrate around the quadrangles at a center, dropping off in density away from monumental constructions. The largest, most complex court units within multiple quadrangle sites serve as foci for the densest aggregations of smaller structures, while each successively simpler court is surrounded by fewer and more dispersed constructions (Figure 7). Though variations in site planning exist, there is still a remarkable absence of structural diversity and organizational patterns throughout the centers of this network. Such distinctive Maya structures as the temple, palace, or ball court have not been clearly identified here.

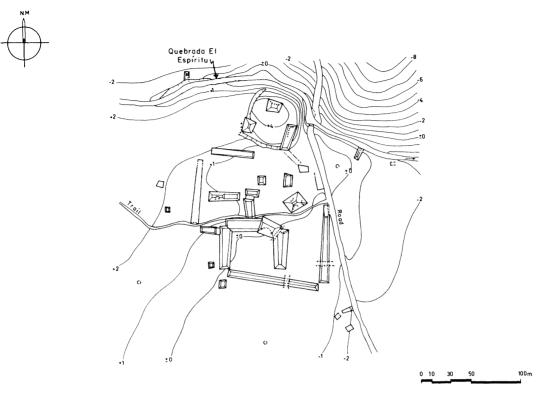


Figure 5. Site of Las Tapias.

Monumental platforms were almost invariably faced on all four sides by low terraces. Unworked river cobbles form the 35–40-cm-high risers and are surmounted by schist-slab treads that run back ca. 40 cm to the next ascending terrace (Figure 9). These units (referred to here as "step terraces") ascend up and inward to the summit. The use of plaster to cover terrace faces was restricted to Str. 200-77, the largest Playitas platform. Monumental superstructures were built of perishable materials, most commonly *bajareque* (wattle and daub), frequently set on low stone foundations. Humbler structures surrounding the principal courts are earthen platforms faced with low cobble walls and supporting *bajareque* superstructures. Cut-block masonry was only observed on the upper terraces of one of the largest Choco structures (Str. 212-2).

Sites in the lower Motagua network share a number of utilitarian pottery taxa. These include large, unslipped jars with a highly micaceous paste (Mojanal Group in the lower Motagua, Entrada Group in La Entrada), unslipped jars with curvilinear incised designs on their necks and red-painted decorations on rim and/or neck (Encantado Group in the lower Motagua, Masica Incised Group in La Entrada). Orange-slipped, open bowls (Bobos Group in the lower Motagua, Venta Group in La Entrada), and fine-paste, unslipped, burnished bowls (Tipon Group, lower Motagua, Surlo Group in La Entrada; see Sato [1991] and Schortman [1984] for more detailed ceramic descriptions) are also found in both networks. Many of these ceramic groups have close counterparts at contemporary Quiriguá. *Incensario* forms are also very similar between Quiriguá and lower Motagua assemblages. Only one of six *incensario* taxa from the lower Motagua lacks a counterpart at Quiriguá (Benyo 1979; Schortman 1984, 1993). Equally significant as these commonalities is the virtual absence of locally made or imported polychromes. This contrasts with other Late Classic southeast regions where elaborately painted vessels are a significant part of collections from sites of all sizes (Urban and Schortman 1987, 1988). Elite status items, including carved shell and jade, are not represented in lower Motagua artifact collections.

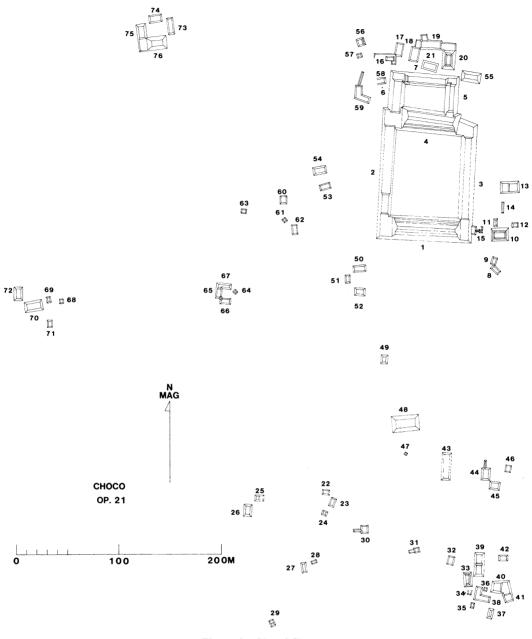


Figure 6. Site of Choco.

Quiriguá's sculptural florescence did not extend into the lower Motagua. Ten uncarved monuments were recorded here: four pecked-stone spheres ca. .5 m in diameter; one shaped column; one massive unmodified slab; three quartz boulders each 1.0 m in diameter; and one low, squat stone cylinder ca. .6 m across. Seven of the monuments are from Las Quebradas; the remaining three were found at Arapahoe Viejo, Las Animas, and Río Negro. These stones were almost invariably recovered within the confines of the massive closed courts, and monuments of different types did not share the same court. Excavations in the environs of four Las Quebradas monuments revealed that they

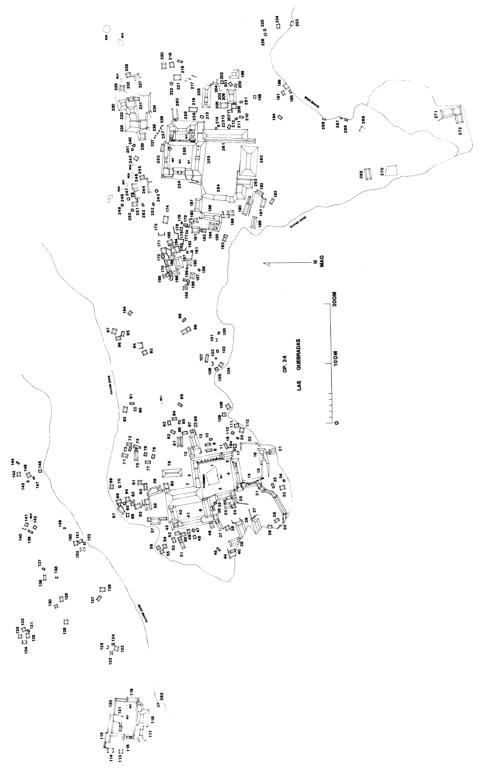


Figure 7. Site of Las Quebradas.

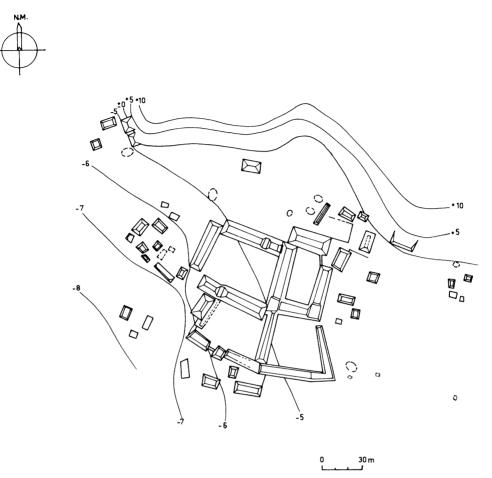


Figure 8. Site of Techin.

were faced by a stone pavement, at least on one side, and associated in three instances with large quantities of *incensario* sherds (the fourth case was insufficiently excavated to test this linkage). It seems likely that the investigated stones, and perhaps all lower Motagua monuments, were ritual foci used by the inhabitants of the surrounding monumental structures. The only other evidence of sculpture is the tenoned stone decorations recorded by Berlin (1952) from Playitas Str. 200-77. These renditions of human heads, torsos, appendages, masks, and assorted ornaments are stylistically similar to examples from Copán (Berlin 1952) and southern Florida examples (Nakamura 1988: 18).

The social systems represented by the Late Classic lower Motagua remains have been described elsewhere (Schortman 1984, 1993). There appear to have been at least seven autonomous polities linked within the lower Motagua network, each dominated by a large center: Las Animas, Quebrada Grande, Las Quebradas, Playitas, Techin, Tras Cerros, and Choco. All are multiple-quadrangle sites save for Techin and Choco. The roughly equivalent sizes of these centers, the considerable amounts of labor invested in their monumental constructions, and their fairly regular spacing, averaging 5.9 km apart within the lower Motagua Valley, all suggest the independence and power of their elite residents. The different sizes of court complexes at multiple quadrangle centers implies that the elite occupants of these units exercised differential control over labor. Those residing in the largest

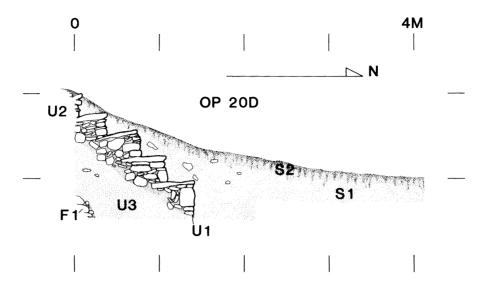


Figure 9. Example of step-terrace-style construction: Str. 200-23, Playitas, lower Motagua Valley.

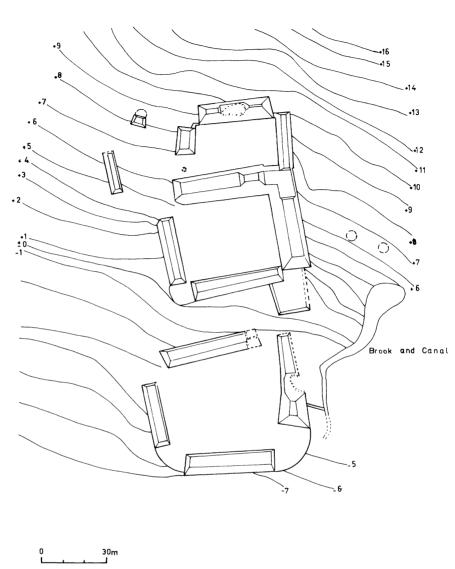
quadrangles could call on the exertions of the greatest number of adherents to raise their edifices. The inhabitants of smaller court complexes had the support of fewer nonelites, reflected in their relatively diminutive quadrangles and reduced number of surrounding, humble platforms. Each lower Motagua domain was probably administered through one or two smaller quadrangle sites. The existence of court complexes at these second-level centers points to the presence of a resident elite. The smaller court sizes reflect the lower level of power and labor control exercised by these notables vis à vis their counterparts in the paramount centers.

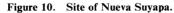
Intermediate Acculturation

Situated physically and culturally on the peripheries of the lower Motagua and Lowland Maya networks are monumental centers that are not part of either of them but share features with both. Nueva Suyapa is one example (Figure 10). Located in the northern Florida Valley, Nueva Suyapa lies roughly equidistant from lower Motagua and Lowland Maya centers. The site core consists of a double quadrangle reminiscent of lower Motagua examples. Nevertheless, the large platforms are apparently faced with a mix of tuff masonry and roughly modified schist slabs instead of step terraces (Nakamura et al. 1991). Late Classic ceramics recovered in test pitting most closely resemble the contemporary Copán assemblage, including large amounts of Copador Polychrome. A mix of lower Motagua and Lowland Maya patterns are present here with the balance weighted in favor of the latter.

The large site of Roncador in the northeastern La Venta Valley exhibits yet another combination of features (Figure 11). A ball court and some additional platforms are faced with cut tuff blocks reflecting Lowland Maya borrowings, while other sizeable platforms were apparently built using roughly modified limestone (Nakamura et al. 1991). Perishable walls, not masonry, capped the summits of all platforms, though plaster covered monumental substructure facings. No sculpture or hieroglyphic inscriptions were found. The form of the site core, with the ball court situated immediately south of a massive rectilinear open plaza, conforms generally to the Lowland Maya template (Ashmore 1986, 1987). Late Classic pottery from the site exhibits close typological links with the lower Motagua network. Copador Polychrome, in particular, is almost absent (Sato 1991). Roncador represents yet another synthesis of Lowland Maya and non-Maya elements within a crossroad location for Late Classic interaction.







DISCUSSION

Gaps remain in our understanding of La Entrada and lower Motagua developments. Recovered data are sufficient, however, to reveal a very complex pattern of elite interaction. Fourteen polities apparently coexisted here in the Late Classic, linked into at least two interaction networks; the Lowland Maya and lower Motagua. The rulers of Nueva Suyapa and Roncador occupied an intermediate ground. The systems are defined by easily visible symbols related to basic proxemic, social, and ideological assumptions, standards, and values of the ruling elite. The material patterns characterizing the lower Motagua and Lowland Maya networks are not closely controlled by features of the physical environment. River cobbles and schist slabs used in step-terrace constructions, for example, are widely distributed, and yet this monumental construction style is limited to one network. Fashioning stone blocks and sculpture was possible in lower Motagua centers and yet was

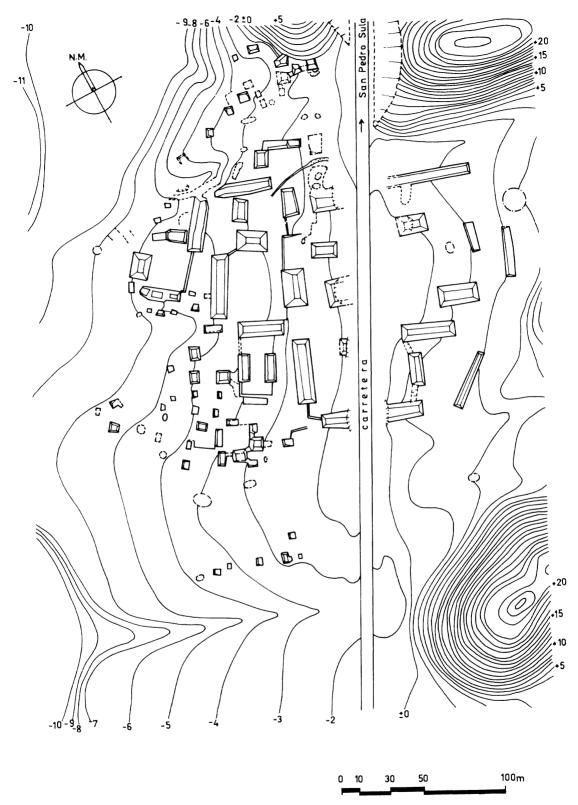


Figure 11. Site of Roncador, Northwest Group.

328

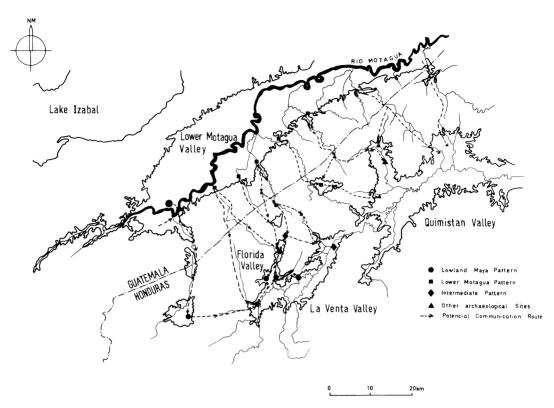


Figure 12. Potential communication routes linking the lower Motagua, La Entrada, and Quimistan valleys during the Late Classic.

rarely done. Aspects of site organization and structure form, which are little restricted by physical environmental features, vary considerably across these areas as well. The material forms described above, therefore, seem to result from choices made by the rulers of the 14 polities under study. These choices are patterned, shared over wide areas, and indicate, we argue, the existence of two salient elite identities linking the paramounts of independent polities.

As noted earlier, salient affiliations are employed in competition over resources. One way in which these personalistic ties are used strategically is in facilitating and controlling interregional exchange. By sharing an affiliation, the trading diasporas of precolonial and contemporary Africa noted earlier overcame barriers of distrust and language that frequently separate the members of different polities (Cohen 1969; Curtin 1975, 1984). These universal impediments to interregional interaction may well have been surmounted by the Lowland Maya and lower Motagua elites in much the same way.

Sharing an identity can also be used to monopolize control of the imports obtained through intersocietal contacts. The case has been made (e.g., Rathje 1972) that the movement of goods across the Classic Maya Lowlands was an elite prerogative. Allowing only those who prominently displayed Lowland Maya identity symbols to participate in intersocietal exchanges would be one way to ensure elite control over commerce (e.g., Cohen 1981; Kipp and Schortman 1989; Wobst 1977). The use of identity membership and its symbols to restrict access to imports is commonly attested in historically known situations such as the trading diasporas of the Swahili (Donley 1982), Hausa (Cohen 1969), and Jahaanke Mori (Curtin 1975) of Africa. The imports acquired through these contacts could then be used as badges of office, separating rulers from ruled, and/or as gifts to dependents, cementing intrasocietal alliances and stimulating surplus production (Brumfiel and Earle 1987; Earle 1987; Ekholm 1978; Friedman 1982; Friedman and Rowlands 1978:224–232; Spencer 1982). Paramount elite control of these items would forge ties of dependency, strengthening

the power of local rulers (Brumfiel 1987; Ekholm 1978; Friedman 1982; Friedman and Rowlands 1978:224–232; Strathern 1971). Interregional interaction, intersocietal elite-identity systems, and local political hierarchies are all closely related (the Hopewell [Braun 1986; Brose and Greber 1979], Chavin [Patterson 1971], and Bell Beaker interaction networks [Shennan 1982, 1986] also exemplify this process). The Lowland Maya and lower Motagua elite affiliations, therefore, served to promote interpolity communication and exchange while vesting control over these politically charged contacts in the hands of participating rulers.

Why were the lower Motagua notables not simply incorporated within the Lowland Maya network? There were no serious obstacles to contact among polities linked by the different identity systems. In fact, the most dramatic physical barrier to interaction, the Sierra de Espíritu Santo range, failed to impede the formation of the lower Motagua network. Direct evidence of interaffiliation contact appears in the form of ceramic and *incensario* taxa shared among members of the Lowland Maya (Quiriguá) and lower Motagua systems. In attempting to answer this question we will offer several hypotheses that must be tested through additional work.

Given the general association between spatially extensive identity networks and the control of interregional exchange, we would argue that the lower Motagua interaction system developed in competition with the Lowland Maya network. Lower Motagua elites were trying to forge trading links with the Honduran side of the sierra independent of Lowland Maya interference. There is some tentative support for this view. The strongest evidence is the location of the largest lower Motagua centers either where potential communication routes to Honduras enter the valley or along these passes in restricted areas of land high in the Sierra de Espíritu Santo. It is hard to account for the presence of large centers, such as Techin, in intramontane pockets with so little arable land unless their very existence was a function of communication along these routes (Figure 12 defines potential Late Classic routes and their relation to known centers. Those following the Ríos Bobos and Chinamito are still used today as indicated by informant reports and the trail systems outlined on the 1/50,000 topographic map of the Guatemalan-Honduran border (see Nakamura 1987b, 1988:14-15). Each of these channels would have provided access to areas of northwestern Honduras that supported sizable, complexly organized populations in the Late Classic-the La Entrada zone, and the Quimistan and Naco valleys among them (Henderson et al. 1979; Schortman et al. 1991; Urban 1986a, 1986b; Urban et al. 1988).

The very rapidity with which these centers seem to have been raised also argues for their creation as part of a conscious plan executed by ruling elite. The lack of acculturation between the lower Motagua and Lowland Maya patterns can also be understood in this light. It has been generally observed that intergroup competition promotes the proliferation of visible material symbols, which serve to differentiate identity holders and work against the adoption of cultural patterns even when the people in question are in regular contact. The abstract qualities of opposition and competition are physically expressed through material symbols which reinforce cooperation within the salient affiliations in conflict (e.g., Blu 1980; Hodder 1977, 1979). The Lowland Maya might, therefore, have consciously striven to restrict the trappings of their identity, thus excluding lower Motagua potentates from pan-lowland exchange networks by refusing them access to the critical symbols of Lowland Maya identity membership. Denied participation in this network, lower Motagua notables created their own interaction system incorporating very little from their Lowland Maya neighbors and set about monopolizing contacts with other Maya and non-Maya portions of the southeast.

The kinds of evidence needed to support this interpretation, i.e., the goods that lower Motagua notables wanted to control, are still only sparsely represented in our collections. Obsidian is the largest category of imported materials represented in lower Motagua assemblages, but the precise route(s) by which it arrived is not certain (the chipped-stone assemblage excavated from lower Motagua centers consists almost exclusively of this material). It is possible that Quiriguá's strategic position astride the Río Motagua gave it a local edge in competition over access to obsidian derived from large flows within the Guatemalan Highlands to the southeast (Ashmore 1981; Sharer 1978, 1990). Lower Motagua rulers, seeking to break this monopoly, would then be forced to forge north-south links across the sierra. These ties would permit the lower Motagua polities to tap into other commercial networks along which Guatemalan obsidian was moved as well as new sources of this

stone from Honduras (e.g., La Esperanza). Recent neutron-activation analyses of La Entrada obsidian combined with visual assessments, in fact, suggest the presence of an as yet unidentified flow(s) somewhere in the La Entrada/lower Motagua area (Aoyama and Glascock 1991). Material from this provisionally identified source(s) is found in fairly large amounts within both the northeast La Venta Valley and the Tras Cerros pocket. Efforts to control such a deposit(s) may have motivated the creation of the lower Motagua network.

Some pottery, the sources of which most likely lie within northwestern Honduras, has also been identified in lower Motagua assemblages, albeit in small amounts. Lower Motagua artifact collections are quite small, and we have yet to excavate significant portions of these massive centers. The rigorous testing of the above propositions, therefore, must await further fieldwork.

What set off this pattern of network building in the last Late Classic centuries? One possibility is a weakening of the powerful center of Copán. While dating of lower Motagua sites remains tentative, it is interesting to note that Quiriguá's much-touted victory over Copán in A.D. 737 (Jones and Sharer 1986; Riese 1986; Sharer 1978, 1988, 1990) coincides with the apparent initiation of the lower Motagua network and the building of its monumental foci. The Quiriguá–Copán conflict might be symptomatic of an interval of instability and confrontation in the southeast. The Late Classic marks a period of sociopolitical florescence throughout the southeast, and this was especially the case in western Honduras (Ashmore et al. 1987; Henderson 1983; Schortman et al. 1986, 1991; Urban et al. 1988). Polities in many areas reached levels of complexity and centralization unmatched in earlier or later epochs. This expansion may have upset preexisting power balances. Under such circumstances elites would have acted to enhance their local positions through forging new ties and throwing off the domination of earlier preeminent societies, in particular, Copán. This seems to have been the case at Quiriguá (Sharer 1978, 1988, 1990), where we are fortunate to have written texts to which we can refer. The activity along the lower Motagua network suggests that similar processes were in operation here as well.

Threatened Copán rulers had to adapt to these volatile times. The increasing militarism evident in Late Classic Copán iconography undoubtedly reflects one such reaction (Baudez 1986; Fash 1988; Fash and Fash 1990). The establishment of new, or reinforcement of old, alliance networks was another. The latter strategy seems to be reflected in the material patterns of Late Classic La Entrada. Copán most likely forged ties with the southern La Venta and Florida valleys during the rule of Butz Chan in the late sixth century A.D. (e.g., Schele 1991). On or around A.D. 672, Butz Chan's successor, Smoke Imix, may have established hegemony over Quiriguá as recorded on Monument 12 (Altar L) from the latter center (Fash 1988:160; Fash and Fash 1990:30; Sharer 1990:64, 106). The sixth through seventh centuries witnessed both the consolidation of centralized control within the Copán core and militaristic expansion beyond it (Fash 1988:160). Evidence for a Copanec presence in the La Entrada region remains weak at this time, most efforts of the early dynasts being directed toward Quiriguá.

It has been argued elsewhere that Copán's interest in Quiriguá derived from the latter's strategic position along important jade and obsidian exchange networks (Fash 1988:160; Hammond 1972; Sharer 1990:101–102; 106–107). The emphasis shifts dramatically following A.D. 737. The dated hieroglyphic inscriptions from Los Higos and El Abra both fall near the end of the eighth century and explicitly enunciate Maya ceremonial themes as well as interelite exchanges (Pahl 1977; Schele 1991). The concentration of texts after A.D. 737 strongly indicates an intensification of Copán–La Entrada alliances during this interval. Along the same lines, Altar 1 from the large center of Río Amarillo ca. 30 km east of Copán on a potential route to the La Entrada zone also dates to the late eighth century (Riese 1988:87). This inscription makes reference to Yax-Pac, the last significant Copán lord. Río Amarillo, like more distant Los Higos and Las Pilas, may have had its own emblem glyph (Pahl 1977:142–148).

The spread of distinctive Maya elite behavioral forms to the La Entrada region and intervening zones may well have been part of Copán's strategy to strengthen its ties with centers strategically positioned to control exchanges with large portions of the southeast (also see Urban and Schortman 1988). These ties would help compensate for Quiriguá's secession from the Copán-focused network and growing competition from the lower Motagua interaction system. The most effective way to

secure these new alliances would be through the extension of the Lowland Maya elite identity to the scions of the La Entrada polities, alliances possibly reinforced through the actual exchange of elite personnel (Pahl 1977; Schele 1991).

The intermediate acculturation polities probably represent the results of complex interaction processes that occurred in crossroad locations not fully incorporated within a single identity network. Instead, sites such as Nueva Suyapa and Roncador seem to have been venues for exchanges among participants in several such systems.

What we have presented are speculations that raise a host of questions. We hope that our colleagues will be sufficiently inspired, or frustrated, by this exposition to pursue more intensive research on issues of identity formation. Whatever the fate of our hypotheses, however, we think it is clear that polities on the margins of developed states are not passive recipients of core initiatives, ideas, and practices. "Peripheral" rulers, instead, forge their own solutions to regional problems. At times, as in some parts of La Entrada, these solutions bring them into closer contact with core paramounts and encourage the adoption of at least some trappings from the latter. In other cases, as in the lower Motagua network, the elite choose or are compelled into competition with their complexly organized neighbors, stressing their distinctiveness from them. The results of these complex processes and decisions are the material patterns we recover. In the southeast such "traits" have traditionally been used to define the limits of a static Lowland Maya culture (e.g., Longyear 1947; Lothrop 1939). Looked at in another way, they have much to tell us about dynamic processes of interaction and sociopolitical change.

Acknowledgments. We would like to thank all of those scholars whose comments on earlier drafts of this paper greatly contributed to its development. These include Wendy Ashmore, Rutgers University, Robert Sharer, University of Pennsylvania, and Patricia Urban, Kenyon College for their insightful and tactful remarks. We are also deeply indebted to the National Geographic Society, National Science Foundation (BNS 76-24189), University Museum (Francis Boyer Museum Fund), Mr. Landon T. Clay (lower Motagua and Quiriguá), and the Japan International Cooperation Agency (La Entrada) for their financial support of our work. The Instituto Hondureño de Antropología e Historia and the Instituto de Antropología e Historia (Guatemala) provided invaluable assistance throughout our research efforts, and we extend our heartfelt thanks to their directors (Lic. Cruz and Arq. Casco, Honduras, and Lics. Lujan and Polo Sifontes, Guatemala) and staff. We are also grateful to Prudence Rice, editor, *Latin American Antiquity*, and three anonymous reviewers for the time and intelligence they devoted to improving an earlier version of this article. Needless to say, all lapses of logic, sense, and taste remain our fault alone.

REFERENCES CITED

AID Resources Inventory Center

1966 Honduras AID/RIC GIPR No. 5. Inventario nacional de recursos físicos: Central America y Panama. AIR Resources Inventory Center, Corps of Engineers, Washington, D.C.

Aoyama, K.

1991 Lítica. In Investigaciones arqueológicas en la región de La Entrada, departamentos de Copán y Santa Bárbara, Honduras, C.A.: Primera fase, vol. 2, edited by S. Nakamura, K. Aoyama, and E. Uratsuji. Instituto Hondureño de Antropología e Historia, Servicio de Voluntarios Japoneses para la Cooperación con el Extranjero, San Pedro Sula, in press.

Aoyama, K., and M. Glascock

1991 Análisis de activación neutrónica (NAA) para identificar las fuentes de obsidiana—examen ciego de los resultados del análisis visual. In Investigaciones arqueológicas en la región de La Entrada, departamentos de Copán y Santa Bárbara, Honduras, C.A.: Primera fase, vol. 2, edited by S. Nakamura, K. Aoyama, and E. Uratsuji. Instituto Hondureño de Antropología e Historia, Servicio de Voluntarios Japoneses para la Cooperación con el Extranjero, San Pedro Sula, in press.

Arens, W.

1978 Changing Patterns of Ethnic Identity and Prestige in East Africa. In *Perspectives on Ethnicity*, edited by R. Holloman and S. Arutiunov, pp. 211–220. Mouton, The Hague. Ashmore, W.

1981 Precolumbian Occupation at Quiriguá: Settlement Patterns in a Classic Maya Center. Ph.D. dissertation, University of Pennsylvania. University Microfilms, Ann Arbor.

1984 Quiriguá Archaeology and History Revisited. Journal of Field Archaeology 11:365-380.

1986 Petén Cosmology in the Maya Southeast: An Analysis of Architecture and Settlement Patterns at Classic Quiriguá. In *The Southeast Maya Periphery*, edited by P. Urban and E. Schortman, pp. 35–49. University of Texas Press, Austin.

1987 Cobble Crossroads: Gualjoquito Architecture and External Elite Ties. In Interaction on the Southeast Mesoamerican Frontier: Prehistoric and Historic Honduras and El Salvador, edited by E. J. Robinson, pp. 28–48. BAR International Series 327. British Archaeological Reports, Oxford.

1991 Precolumbian Occupation at Quiriguá, Guatemala: Settlement Patterns in a Classic Maya Center. Ms. on file, University Museum, University of Pennsylvania (to be published in Quiriguá Reports, Museum Monographs, University Museum, University of Pennsylvania).

Ashmore, W., P. Urban, E. Schortman, J. Benyo, J. Weeks, and S. Smith

1987 Ancient Society in Santa Barbara, Honduras. National Geographic Research 3:232–254. Barnes G

1986 Jiehao, Tonghao: Peer Relations in East Asia. In *Peer Polity Interaction and Sociopolitical Change*, edited by C. Renfrew and J. Cherry, pp. 79–91. Cambridge University Press, Cambridge.

Barth, F.

1969 Introduction. In *Ethnic Groups and Boundaries: The Social Organization of Culture Difference*, edited by F. Barth, pp. 9–38. Little, Brown, Boston.

by F. B Basham, R.

1976 Ethnicity as a Total Institution. Proceedings of the Central States Anthropological Society, Selected Papers 2:8–17.

Baudez, C.

1986 Iconography and History at Copán. In *The Southeast Maya Periphery*, edited by P. Urban and E. Schortman, pp. 17–26. University of Texas Press, Austin.

Baudez, C. (editor)

1983 Introducción a la arqueología de Copán, Honduras. 3 vols. Secretaria del Estado en el Despacho de Cultura y Turismo, Tegucigalpa.

Beaudry, M.

1987 Comments on Frontier Interaction. In Interaction on the Southeast Mesoamerican Frontier: Prehistoric and Historic Honduras and El Salvador, edited by E. J. Robinson, pp. 446–454. BAR International Series 327. British Archaeological Reports, Oxford.

Benyo, J.

1979 The Pottery Censers of Quiriguá, Izabal, Guatemala. Unpublished Masters thesis, Department of Anthropology, State University of New York, Albany.

Berlin, H.

1952 Novedades arqueológicas. Annales de Antropología e Historia de Guatemala 2:41-46.

Blu, K.

1980 The Lumbee Problem: The Making of an American Indian People. Cambridge University Press, Cambridge.

Boone, E., and G. Willey (editors)

1988 The Southeast Classic Maya Zone. Dumbarton Oaks, Washington, D.C.

Braun, D.

1986 Midwestern Hopewellian Exchange and Supralocal Interaction. In *Peer Polity Interaction and Sociopolitical Change*, edited by C. Renfrew and J. Cherry, pp. 117–126. Cambridge University Press, Cambridge. Brose, D., and N. Greber (editors)

1979 Hopewell Archaeology: The Chillicothe Conference. Kent State University Press, Kent, Ohio. Brumfiel, E.

1987 Elite and Utilitarian Crafts in the Aztec State. In Specialization, Exchange, and Complex Societies, edited by E. Brumfiel and T. Earle, pp. 102–118. Cambridge University Press, Cambridge.

Brumfiel, E., and T. Earle

1987 Specialization, Exchange, and Complex Societies: An Introduction. In *Specialization, Exchange, and Complex Societies*, edited by E. Brumfiel and T. Earle, pp. 1–9. Cambridge University Press, Cambridge. Cohen, A.

1969 Custom and Politics in Urban Africa: A Study of Hausa Migrants in Yoruba Towns. University of California Press, Berkeley.

1981 The Politics of Elite Culture. University of California Press, Berkeley.

Cohen, R.

1978 Ethnicity: The Problem and Focus in Anthropology. In *Annual Reviews in Anthropology*, vol. 7, edited by B. Siegel, A. Beals, and S. Tyler, pp. 379–403. Annual Reviews, Palo Alto.

Curtin, P.

1975 Economic Change in Precolonial Africa: Senegambia in the Era of the Slave Trade. University of Wisconsin Press, Madison.

1984 Cross-Cultural Trade in World History. Cambridge University Press, Cambridge.

Deagan, K.

1983 Spanish St. Augustine: The Archaeology of a Colonial Creole Community. Academic Press, New York. Despres, L.

1975 Ethnicity and Resource Competition in Guyanese Society. In Ethnicity and Resource Competition in Plural Societies, edited by L. Despres, pp. 87-117. Mouton, The Hague.

Donley, L.

1982 House Power: Swahili Space and Symbolic Markers. In *Symbolic and Structural Archaeology*, edited by I. Hodder, pp. 63–73. Cambridge University Press, Cambridge.

Earle, T.

1987 Specialization and the Production of Wealth: Hawaiian Chiefdoms and the Inka Empire. In *Specialization, Exchange, and Complex Societies*, edited by E. Brumfiel and T. Earle, pp. 64–75. Cambridge University Press, Cambridge.

Earnest, H., and A. Demarest

1987 The Southern Frontier as a Cultural Boundary: Differential Rates of Change in Central and Western El Salvador. In Interaction on the Southeast Mesoamerican Frontier: Prehistoric and Historic Honduras and El Salvador, edited by E. J. Robinson, pp. 215–226. BAR International Series 327. British Archaeological Reports, Oxford.

Ekholm, K.

1978 External Change and the Transformation of Central African Social Systems. In *The Evolution of Social Systems*, edited by J. Friedman and M. Rowlands, pp. 115–136. University of Pittsburgh Press, Pittsburgh. Fash, W.

1983 Classic Maya State Formation: A Case Study and Its Implications. Unpublished Ph.D. dissertation, Department of Anthropology, Harvard University, Cambridge.

1988 A New Look at Maya Statecraft from Copán, Honduras. Antiquity 62:157-169.

Fash, W., and B. Fash

1990 Scribes, Warriors, and Kings: The Lives of the Copán Maya. Archaeology 43:26-35.

Freidel, D.

1979 Culture Areas and Interaction Spheres: Contrasting Approaches to the Emergence of Civilization in the Maya Lowlands. *American Antiquity* 44:36–54.

1981 Civilization as a State of Mind. In *Transformations to Statehood*, edited by G. Jones and R. Kautz, pp. 188–227. Cambridge University Press, Cambridge.

Friedman, J.

1982 Catastrophe and Continuity in Social Evolution. In *Theory and Explanation in Archaeology: The Southampton Conference*, edited by C. Renfrew, M. Rowlands, and B. Segraves, pp. 175–196. Academic Press, New York.

Freidman, J., and M. Rowlands

1978 Notes Toward an Epigenetic Model of the Evolution of Civilization. In *The Evolution of Social Systems*, edited by J. Freidman and M. Rowlands, pp. 201–276. University of Pittsburgh Press, Pittsburgh. Hammond, N.

1972 Obsidian Trade Routes in the Mayan Area. Science 178:1092-1093.

Handelman, D.

1977 The Organization of Ethnicity. Ethnic Groups 1:187-200.

Henderson, J. (editor)

1983 Archaeology in Northwestern Honduras: Interim Reports of the Proyecto Arqueológico Sula, vol. 1. Intercollege Program in Archaeology, Cornell University, Ithaca.

Henderson, J., I. Wallace, A. Wonderley, and P. Urban

1979 Archaeological Investigations in the Valle de Naco, Northwestern Honduras: A Preliminary Report. Journal of Field Archaeology 6:169–192.

Hodder, I.

1977 The Distribution of Material Culture Items in the Baringo District, Western Kenya. Man 12:239–269.
1979 Economic and Social Stress and Material Culture Patterning. American Antiquity 44:446–454.

Hodder, I. (editor)

1978 The Spatial Organisation of Culture. University of Pittsburgh Press, Pittsburgh.

Jones, C., and R. Sharer

1986 Archaeological Investigations in the Site Core of Quiriguá, Guatemala. In *The Southeast Maya Periphery*, P. Urban and E. Schortman, pp. 27-34. University of Texas Press, Austin.

Jones, C., W. Ashmore, and R. Sharer

1983 The Quiriguá Project: 1977 Season. In *Quiriguá Reports*, vol. 2, edited by E. Schortman and P. Urban, pp. 1–38. Museum Monographs, The University Museum, University of Pennsylvania, Philadephia.

Kamp, K., and N. Yoffee

1981 Ethnicity in Ancient Western Asia During the Early Second Millenium B.C.: Archaeological Assessments and Ethnoarchaeological Perspectives. *Bulletin of the American School for Oriental Research* 237: 85-104.

Kipp, R., and E. Schortman

1989 The Political Impact of Trade on Chiefdoms. American Anthropologist 91:370-385.

Longyear, J. III

1947 Cultures and Peoples of the Southeastern Maya Frontier. *Theoretical Approaches to Problems* 3. Carnegie Institution, Washington, D.C.

Lothrop, S.

1921 The Stone Statues of Nicaragua. American Anthropologist 23:311–319.
1939 The Southeastern Frontier of the Maya. American Anthropologist 41:42–54.

Lyman, S., and W. Douglass

1973 Ethnicity: Strategies of Collective and Individual Impression Management. Social Research 40:344– 365.

McGuire, R.

1982 The Study of Ethnicity in Historical Archaeology. Journal of Anthropological Archaeology 1:159-178. Morley, S.

1920 The Inscriptions at Copán. Publication No. 219. Carnegie Institution of Washington, Washington, D.C.

Nakamura, S.

1987a Archaeological Investigations in the La Entrada Region, Honduras: Preliminary Results and Interregional Interaction. In Interaction on the Southeast Mesoamerican Frontier: Prehistoric and Historic Honduras and El Salvador, edited by E. J. Robinson, pp. 129-141. BAR International Series 327. British Archaeological Reports, Oxford.

1987b Provecto arqueológico La Entrada, temporada 1986–1987: Resultados preliminares e interacción inter-regional. Revised version of a paper presented at the IV Seminaro de la Arqueología Hondureña, La Ceiba, Honduras. Ms. on file, La Entrada Archaeological Project, Copán, Honduras.

1988 Reconocimiento arqueológico en el valle inferior del Motagua, Izabal, Guatemala. Ms. on file, Instituto de Antropología e Historia, Guatemala City.

Nakamura, S., K. Aoyama, and E. Uratsuji (editors)

1991 Investigaciones arqueológicas en la región de La Entrada, departamentos de Copán y Santa Bárbara, Honduras, C.A.: Primera fase. 3 vols. Instituto Hondureño de Antropología e Historia, Servicio de Voluntarios Japoneses para la Cooperación con el Extranjero, San Pedro Sula, in press.

Nowak, T.

1973a Mercantilism and Colonization: A Study of Prehistoric Regional Community Patterning and Cultural Change in the Lower Motagua Valley, Guatemala. Ms. on file, Peabody Museum, Harvard University, Cambridge.

1973b The Lower Motagua Valley Survey Project: First Preliminary Report. Ms. on file, Peabody Museum, Harvard University, Cambridge.

1975 Prehistoric Settlement and Interaction Networks in the Lower Motagua Valley, Guatemala: A Regional Analysis. Ms. on file, Peabody Museum, Harvard University, Cambridge.

O'Brien, J.

1986 Toward a Reconstitution of Ethnicity: Capitalist Expansion and Cultural Dynamics in Sudan. American Anthropologist 88:898-907.

Pahl, G.

1977 The Inscriptions of Río Amarillo and Los Higos: Secondary Centers of the Southeastern Maya Frontier. Journal of Latin American Lore 3:133-154.

Patterson, T.

1971 Chavin: An Interpretation of Its Spread and Influence. In The Dumbarton Oaks Conference on Chavin, edited by E. Benson, pp. 29-48. Dumbarton Oaks, Washington, D.C.

Rapoport, A.

1982 The Meaning of the Built Environment: A Nonverbal Communication Approach. Sage, Beverly Hills. Rathje, W.

1972 Praise the Gods and Pass the Metates: A Hypothesis of the Development of Lowland Rainforest Civilization. In Contemporary Archaeology, edited by M. Leone, pp. 365-392. Southern Illinois University Press, Carbondale.

Renfrew, C.

1986 Introduction: Peer Polity Interaction and Socio-Political Change. In Peer Polity Interaction and Socio-Political Change, edited by C. Renfrew and J. Cherry, pp. 1-18. Cambridge University Press, Cambridge. Richardson, F.

1940 Non-Maya Monumental Sculpture of Central America. In The Maya and Their Neighbors, edited by C. Hay, R. Linton, S. Lothrop, H. Shapiro, and G. Vaillant, pp. 395–416. Dover, New York.

Riese, B.

1984 Una escudilla de alabastro con inscripciones Maya, procedente de La Florida de Copán, Honduras. Ms. on file, Instituto Hondureño de Antropología e Historia, Tegucigalpa, Honduras.

1986 Late Classic Relationship Between Copán and Quiriguá: Some Epigraphic Evidence. In The Southeast Maya Periphery, edited by P. Urban and E. Schortman, pp. 94-101. University of Texas Press, Austin.

1988 Epigraphy of the Southeast Zone in Relation to Other Parts of Mesoamerica. In The Southeast Classic Maya Zone, edited by E. Boone and G. Willey, pp. 67-94. Dumbarton Oaks, Washington, D.C. Rovce, A.

1982 Ethnic Identity: Strategies of Diversity. Indiana University Press, Bloomington.

Sabloff, J.

1986 Interaction Among Classic Maya Polities: A Preliminary Examination. In *Peer Polity Interaction and Socio-Political Change*, edited by C. Renfrew and J. Cherry, pp. 109–116. Cambridge University Press, Cambridge.

Sanders, W. T. (editor)

1986 *Excavaciones en el área urbana de Copán*, tomo I. Secretaria de Cultura y Turismo, Instituto Hondureño de Antropología e Historia, Tegucigalpa.

Sapper, K.

1895 Altindianische Ansiedlungen in Guatemala und Chiapas. Veroffentligingen aus den Koniglichen Museum zur Volkerkund. Bd. IV, heft I.

1897 Das Nordiche Mittel-America nebst Cinem Ausflug nach dom Hochland von Anahuac. Berlin.

1898 Die Ruinen von Mixco in Guatemala. Intern Arch. fir Ethnografie, Bd. II.

Sato, E.

1991 Cerámica. In Investigaciones arqueológicas en la región de La Entrada, departamentos de Copán y Santa Bárbara, Honduras, C.A.: Primera fase, vol. 2, edited by S. Nakamura, K. Aoyama, and E. Uratsuji. Instituto Hondureño de Antropología e Historia, Servicio de Voluntarios Japoneses para la Cooperación con el Extranjero, San Pedro Sula, in press.

Schele, L.

1991 The Inscriptions of La Entrada Region, Copán. In Investigaciones arqueológicas en la región de La Entrada, departamentos de Copán y Santa Bárbara, Honduras, C.A.: Primera fase, vol. 2, edited by S. Nakamura, K. Aoyama, and E. Uratsuji. Instituto Hondureño de Antropología e Historia, Servicio de Voluntarios Japoneses para la Cooperación con el Extranjero, San Pedro Sula, in press.

Schortman, E.

- 1984 Archaeological Investigations in the Lower Motagua Valley, Izabal, Guatemala: A Study in Monumental Site Function and Interaction. Ph.D. dissertation, University of Pennsylvania. University Microfilms, Ann Arbor.
- 1986 Maya/Non-Maya Interaction Along the Late Classic Southeast Maya Periphery: The View from the Lower Motagua Valley, Guatemala. In *The Southeast Maya Periphery*, edited by P. Urban and E. Schortman, pp. 114–137. University of Texas Press, Austin.
- 1989 Interregional Interaction in Prehistory: The Need for a New Perspective. *American Antiquity* 54:52–65.
- 1993 Archaeological Investigations in the Lower Motagua Valley, Izabal, Guatemala: A Study in Monumental Site Function and Interaction. Quiriguá Reports, vol. 4. Museum Monographs, The University Museum, University of Pennsylvania, in press. Ms. 1991.

Schortman, E., and P. Urban

1986 Introduction. In. *The Southeast Maya Periphery*, edited by P. Urban and E. Schortman, pp. 1–14. University of Texas Press, Austin.

1987 Modeling Interregional Interaction in Prehistory. In *Advances in Archaeological Method and Theory*, vol. 11, edited by M. B. Schiffer, pp. 37–95. Academic Press, New York.

Schortman, E., P. Urban, W. Ashmore, and J. Benyo

1986 Interregional Interaction in the Southeast Maya Periphery: The Santa Barbara Archaeological Project 1983–1984 Seasons. *Journal of Field Archaeology* 13:259–272.

- Schortman, E., P. Urban, M. Ausec, S. Connell, L. Neff, C. Siders, S. Smith, L. True, L. Aldrete, E. Bell, S. Buchmueller, L. Collins, J. Douglass, H. Henderson, K. Miller, N. Ross, and S. Yates
 - 1991 Sociopolitical Hierarchy and Craft Production: The Economic Bases of Elite Power in a Southeast Mesoamerican Polity. Submitted to Instituto Hondureño de Antropología e Historia, Tegucigalpa, Honduras. Copies available from the authors.

SECOPT

1986 Guia para investigadores de Honduras. Secretaria de Communicaciones, Obras Publicas, y Transporte, Tegucigalpa, Honduras.

Sharer, R.

1978 Archaeology and History at Quiriguá, Guatemala. Journal of Field Archaeology 5:51-70.

1988 Quiriguá as a Classic Maya Center. In *The Southeast Classic Maya Zone*, edited by E. Boone and G. Willey, pp. 31–65. Dumbarton Oaks, Washington, D.C.

1990 Quiriguá: A Classic Maya Center and Its Sculpture. Carolina Academic Press, Durham. Shennan, S.

- 1982 Ideology, Change, and the European Early Bronze Age. In *Symbolic and Structural Archaeology*, edited by I. Hodder, pp. 155–161. Cambridge University Press, Cambridge.
- 1986 Interaction and Change in Third Millennium BC Western and Central Europe. In Peer Polity Interaction and Socio-Political Change, edited by C. Renfrew and J. Cherry, pp. 137–148. Cambridge University Press, Cambridge.
- 1989 Introduction: Archaeological Approaches to Cultural Identity. In Archaeological Approaches to Cultural Identity, edited by S. Shennan, pp. 1–32. Unwin Hyman, London.

Shibutani, T., and K. Kwan

1965 Ethnic Stratification: A Comparative Approach. Macmillan, New York. Skinner E

1975 Competition Within Ethnic Systems in Africa. In *Ethnicity and Resource Competition in Plural Societies*, edited by L. Despres, pp. 131–157. Mouton, The Hague.

Spencer, C.

1982 The Cuicatlán Cañada and Monte Albán: A Study of Primary State Formation. Academic Press, New York.

Squier, E.

1883 Ancient Labourers and Princes of Gran Chimu and New Granada. Frank Leslie's Illustrated Newspaper, April.

Strathern, A.

1971 The Rope of Moka. Cambridge University Press, Cambridge.

Stromsvik, G.

1936 The Ruins of the 'Comanche Farm' in the Motagua Valley. *Maya Research* 3:107–109. Urban, P.

1986a Systems of Settlement in the Precolumbian Naco Valley, Northwestern Honduras. Ph.D. dissertation, University of Pennsylvania. University Microfilms, Ann Arbor.

1986b Precolumbian Settlement in the Naco Valley, Northwestern Honduras. In *The Southeast Maya Periphery*, edited by P. Urban and E. Schortman, pp. 275–295. University of Texas Press, Austin.

Urban, P., and E. Schortman

1987 Copán and Its Neighbors: Patterns of Interaction Reflected in Classic Period Western Honduran Pottery. In *Papers from the 1985 Maya Ceramics Conference*, edited by P. Rice and R. Sharer, pp. 341–395. BAR International Series 345. British Archaeological Reports, Oxford.

1988 The Southeastern Zone Viewed from the East: Lower Motagua-Naco Valleys. In *The Southeast Classic Maya Zone*, edited by E. Boone and G. Willey, pp. 223–267. Dumbarton Oaks, Washington, D.C.

Urban, P., E. Schortman, S. Smith, J. Miller, L. Neff, L. True, M. Ausec, S. Kane, H. Mahan, M. Dall, C. Eaton, D. Schafer, L. Collins, P. Reed, P. Whooley, N. Condon, and R. Goebels

1988 The Naco Valley Archaeological Project, 1988 Season Summary. Ms. on file, Instituto Hondureño de Antropología e Historia, Tegucigalpa, Honduras.

Vincent, J.

1974 The Structuring of Ethnicity. Human Organization 33:375–379.

Vivo Escoto, J.

1964 Weather and Climate in Mexico and Central America. In *Natural Environment and Early Cultures*, edited by R. C. West, pp. 187–215. Handbook of Middle American Indians, vol. 1, R. Wauchope, general editor. University of Texas Press, Austin.

Wagner, P.

1964 Natural Vegetation of Middle America. In *Natural Environment and Early Cultures*, edited by R. C. West, pp. 216–263. Handbook of Middle American Indians, vol. 1, R. Wauchope, general editor. University of Texas Press, Austin.

Webster, D.

1988 Copán as a Classic Maya Center. In *The Southeast Classic Maya Zone*, edited by E. Boone and G. Willey, pp. 5–30. Dumbarton Oaks, Washington, D.C.

Webster, D., and N. Gonlin

1988 Household Remains of the Humblest Maya. Journal of Field Archaeology 15:169-190.

West, R., and J. Augelli

1976 *Middle America: Its Lands and Peoples.* 2nd ed. Prentice Hall, Englewood Cliffs, New Jersey. Whetten, N.

1974 *Guatemala: The Land and the People.* Greenwood Press, Westport, Connecticut. Wiessner, P.

1983 Style and Social Information in Kalahari San Projectile Points. *American Antiquity* 48:253–276. Wobst, H.

1977 Stylistic Behavior and Information Exchange. In For The Director: Research Essays in Honor of James B. Griffin, edited by C. Cleland, pp. 317–342. Anthropological Papers No. 61. Museum of Anthropology, University of Michigan, Ann Arbor.

Worsley, P.

1984 The Three Worlds. University of Chicago Press, Chicago.

Yde, J.

1938 An Archaeological Reconnaissance of Northwestern Honduras. Publication No. 9. Middle American Research Institute, Tulane University, New Orleans.

Received November 19, 1990; accepted October 3, 1991